





#### **Contents:**



Note: Ctrl + Click on the underlined hyperlinks to go to the respective functionalities.







#### Home page



Go the home page of the PARIVESH portal.















# Know Your Exproval tab

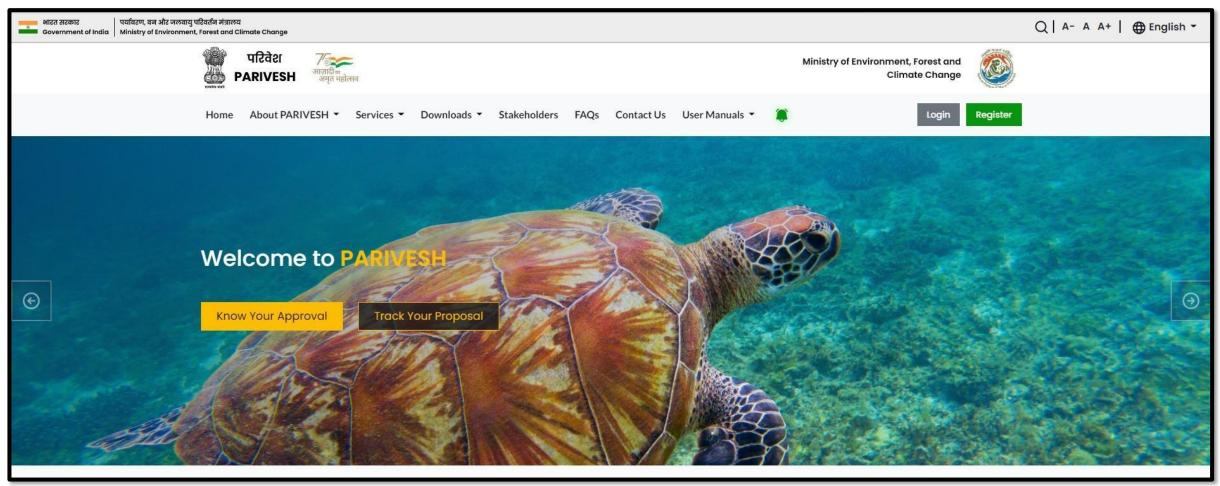


Click on the "Know Your Approval" tab on the PARIVESH homepage, and the user will arrive at the KYA landing screen.

















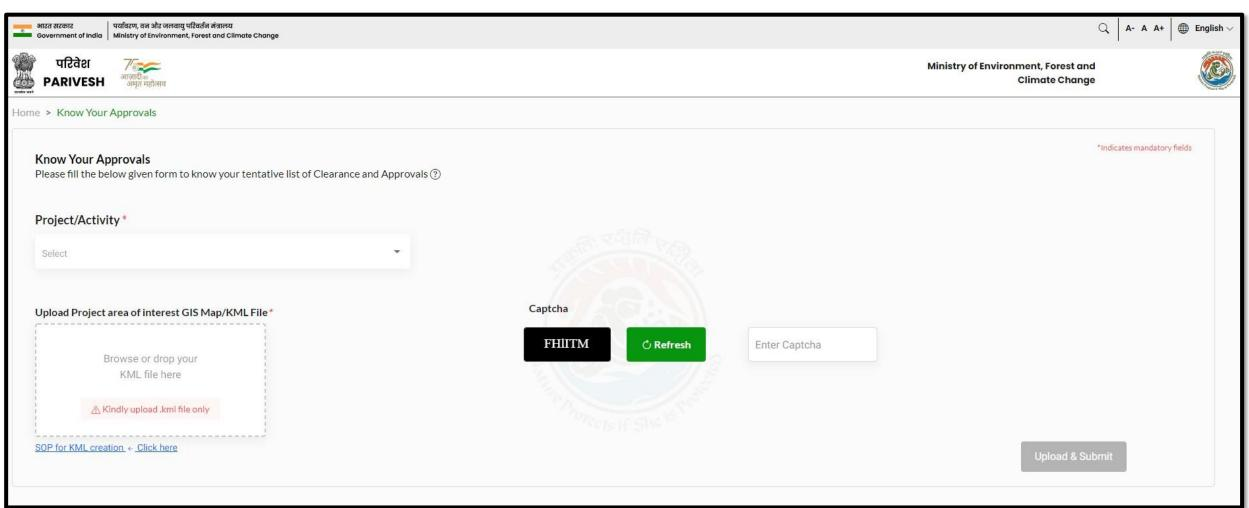
After arriving at the landing page, the user shall get the following options:

- Project/Activity
- Upload Project area of interest GIS Map/KML File
- Enter Captcha
- Upload & Submit















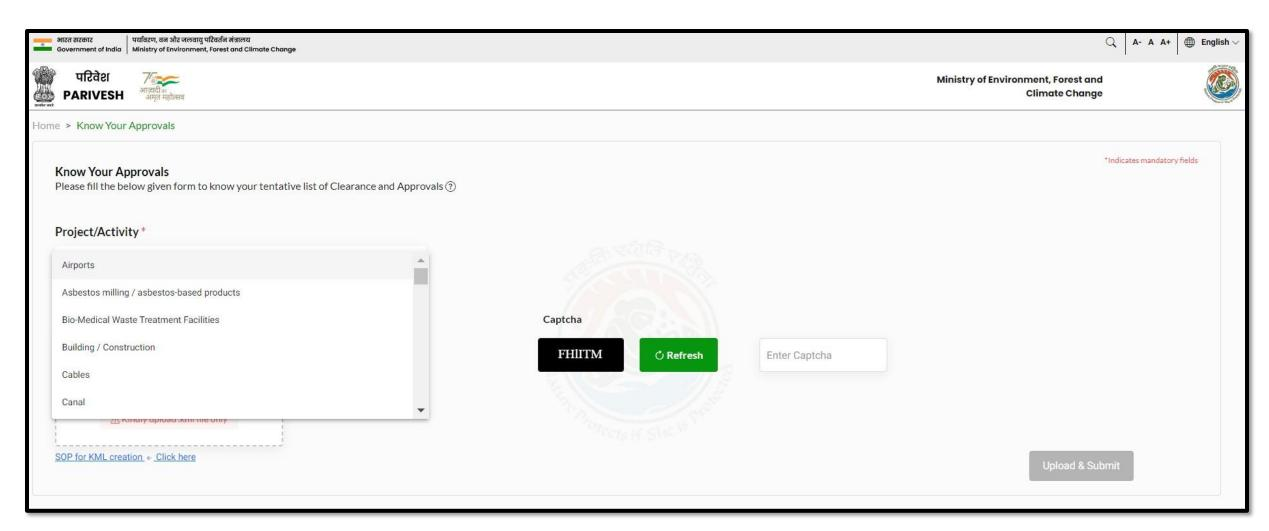


The user gets a provision to select activities listed in the Project/Activity dropdown.















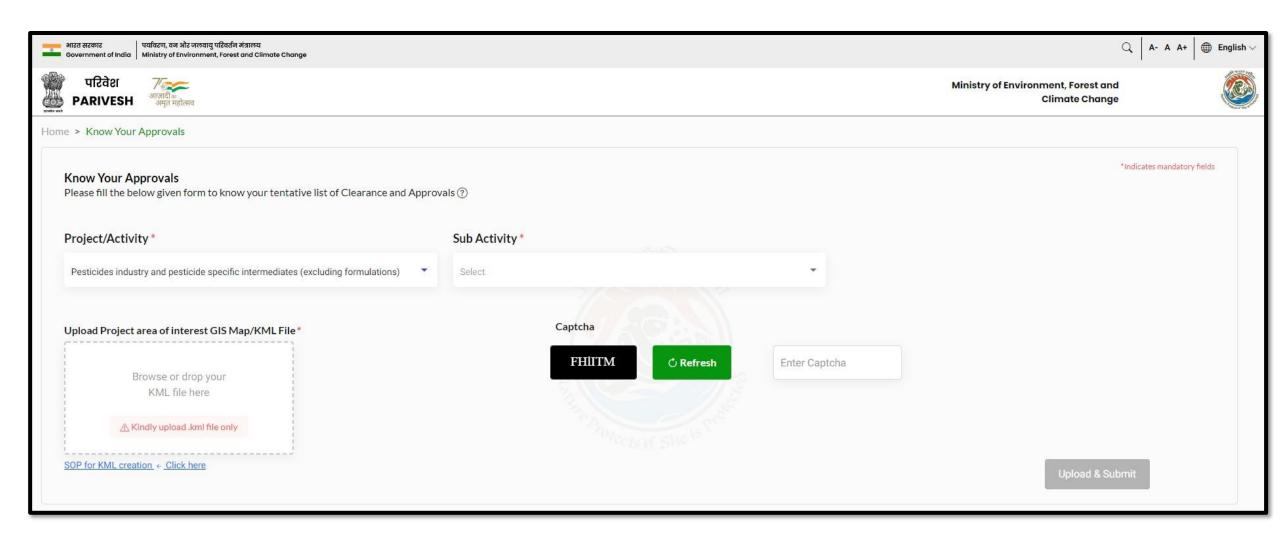


If the user selects any activity such as Pesticides Industry and Pesticide-specific Intermediates, Coal Washeries, Distilleries, etc from the drop-down list, corresponding sub-activities shall appear in the sub-activity drop-down.

















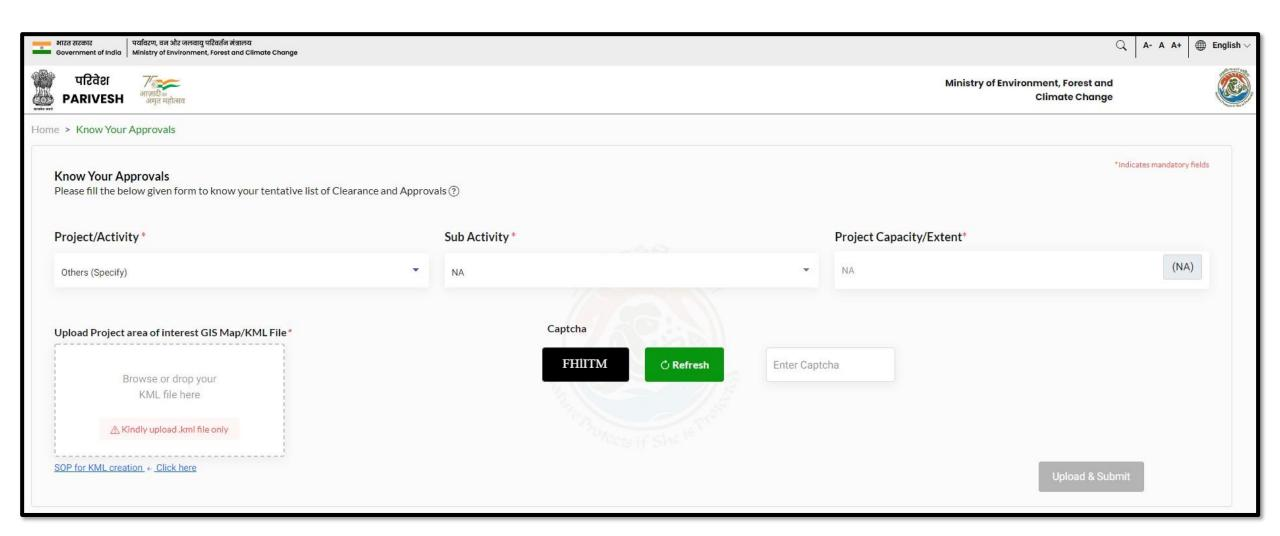
If the user selects "Others" from the drop-down list, a text box will appear for entering the text of the sub-activity. The same of the sub-activity entered shall appear in the report.

Special Case: For activity Townships and Area Development Projects there shall be two capacity to be entered by user Built up area (Sq. mtr) and Covering area (Ha) hence, two input boxes shall appear.















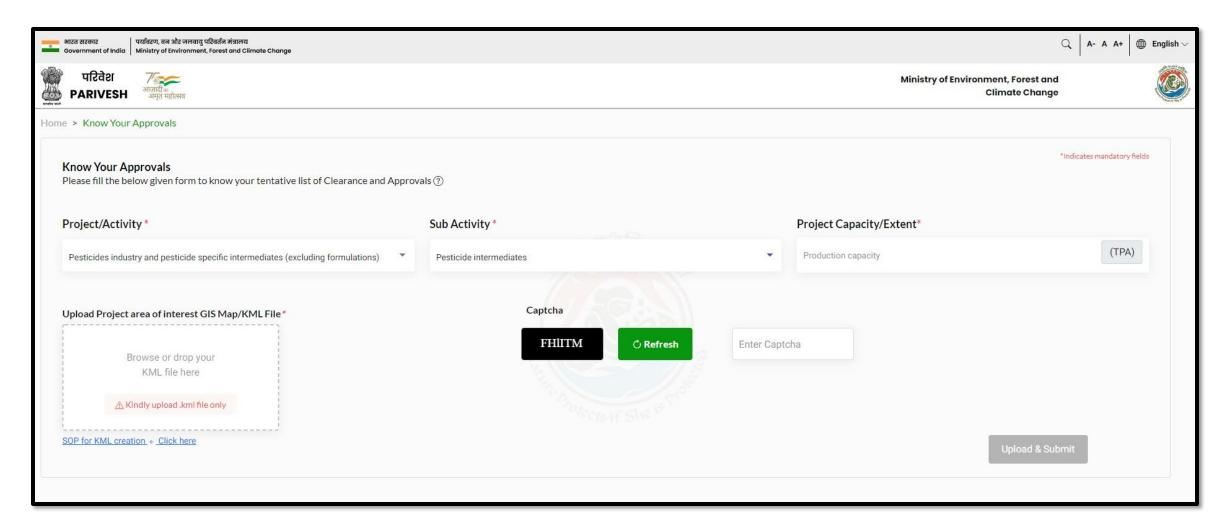


After selecting the Project/Activity, the user is required to select the Sub-Activity from the drop-down list.















#### **Know Your**

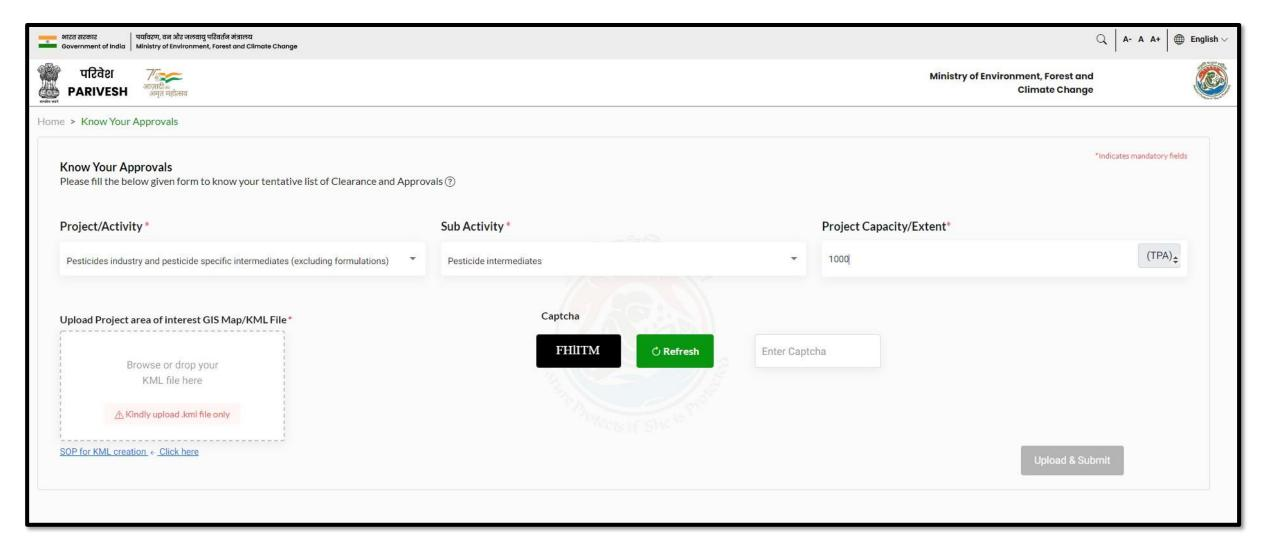


Approvals
After selecting Project/Activity and Sub-Activity, the user is required to enter the "Total Project Area(TPA)".















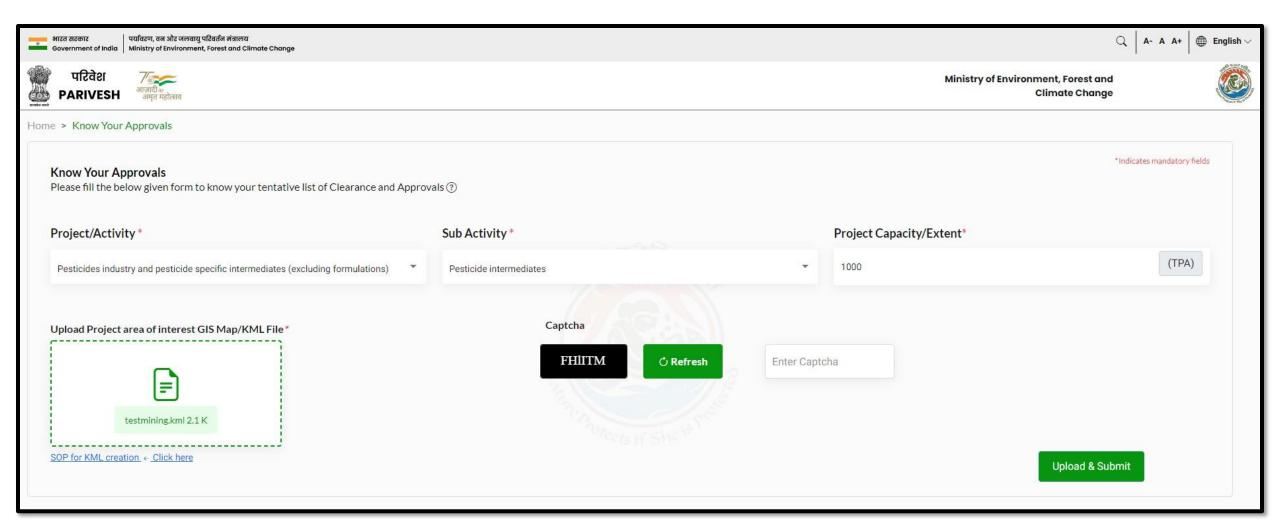


After selecting the Project/Activity, Sub-Activity, and Total Project Area(TPA), the user is required to upload the Project area of interest GIS Map/KML File\*and check whether system-based validation for the file has been applied. If the KML file is not uploaded, the user will get a note saying Note: Please upload KML file only.















#### **GIS Screen**



After submitting all the details, GIS screen will appear and show the location of the project/ activity on the map in zoom view. It will ask the user "Do you want to proceed with current location?".















#### **GIS Screen**



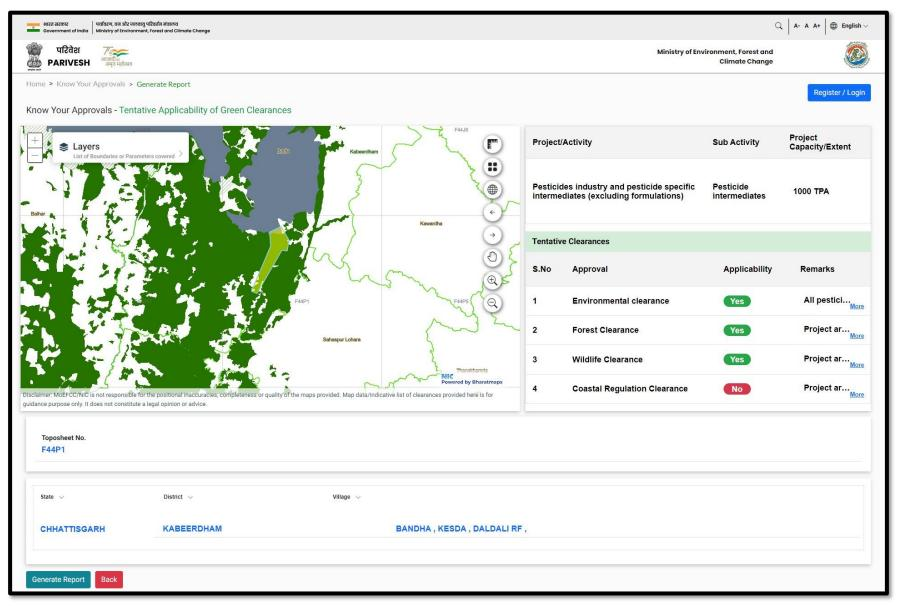
The system will ask the user "Do you want to proceed with current location?".

- On clicking 'YES', the business rules (DSS) shall run to find the clearances applicable as per the activity, sub activity, capacity of the project/ Activity.
- On clicking no, the user will be taken to the KYA Landing Page.















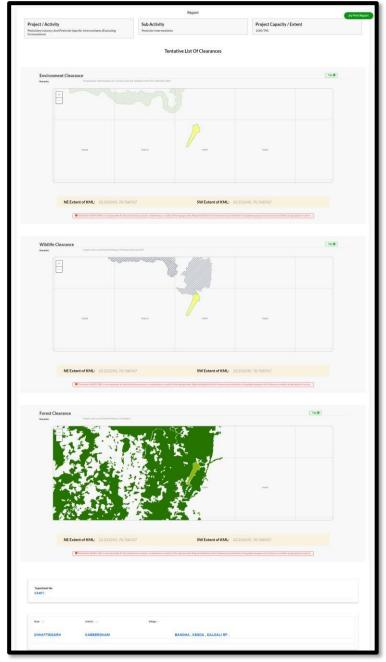
#### **GIS Screen**



The user can generate a report after clicking on the "Generate Report" option.









https://parivesh.nic.in/





